

HEAD OFFICE Causeway Geotech Ltd 8 Drumahiskey Road

Ballymoney Co. Antrim, N. Ireland, BT53 7QL **NI:** +44 (0)28 276 66640

> Registered in Northern Ireland. Company Number: NI610766

REGIONAL OFFICE Causeway Geotech (IRL) Ltd

Unit 1 Fingal House Stephenstown Industrial Estate Balbriggan, Co Dublin, Ireland, K32 VR66 **ROI**: +353 (0)1 526 7465

> Registered in Ireland. Company Number: 633786

www.causewaygeotech.com

Malone O'Regan Consulting Engineers 2B Richview Office Park Clonskeagh Dublin 14 D14 XT57

Project:	24-0213
Site:	Coolaghknock Glebe Soakaway Testing
Report Date:	20th February 2024
Prepared by:	Rachel White B.A. (Mod.) Geoscience

Introduction

At the request of the Malone O'Regan Consulting Engineers, ground investigation works were carried out on the $19^{\rm th}$ and $20^{\rm th}$ February 2024 to facilitate the design and construction of a proposed residential development. The works consisted of four soakaway tests.

The exploratory hole location plan in Appendix A shows the locations of the soakaway pits excavated.

Soakaway tests

Four soakaway tests (SA01- SA04) were carried out in accordance with BRE Digest 365 - Soakaways (BRE, 2016). The pits were excavated using a 3t tracked excavator fitted with a 600mm wide bucket, to depths of 1.50m.

The stability of the trial pit walls was noted on completion.

The results are summarized in Table 1 below:















Table 1 Summary of soakaway tests

GI Ref	Depth (m)	Strata	Infiltration Rate (m/hr)	Comments
SA01	1.50	MADE GROUND: GRAVEL	0.36	
SA02	1.50	SILT	n/a	Water level did not drop sufficiently in 3 hours to derive a result
SA03	1.50	SAND	0.21	
SA04	1.50	SILT	0.11	

Appendix B presents the soakaway pit logs followed by the results and analysis of the infiltration test with photographs of the pits and arising provided in Appendix C.

REFERENCES

BS 1377: 1990: Methods of test for soils for civil engineering purposes. British Standards Institution.

BS 5930: 2015+A1:2020: Code of practice for ground investigations. British Standards Institution.

BS EN 1997-2: 2007: Eurocode 7 - Geotechnical design - Part 2 Ground investigation and testing. British Standards Institution.

BS EN ISO 14688-1: 2002: Geotechnical investigation and testing - Identification and classification of soil - Part 1 Identification and description. British Standards Institution.

Building Research Establishment (2007), BRE Digest 365: Soakaways.



APPENDIX A SITE AND EXPLORATORY HOLE LOCATION PLANS









APPENDIX B SOAKAWAY TEST LOGS AND RESULTS



			Proi	ect No.	Project	Name:		т	rial Pit ID	
A 201				-0213	1 -	hknock Glebe Soakaway Testing		•	ilai i itib	
	CAUS	EWAY EOTECH		dinates	Client:				SA01	
	G	EOTECH			NDFA					
Method:				53.01 E	Client's	Representative:		Sł	neet 1 of 1	
Soakaway Testi	ng		/129	84.41 N	Malone	Malone O'Regan Consulting Engineers				
Plant:				vation	Date:		gger:		FINAL	
3t Tracked Exca) mOD	19/02/	2024 R\	N		TINAL	
Depth (m)	Sample / Tests	Field Records	Level (mOD)	Depth (m)	Legend	Description		Water		
				-		TOPSOIL			_	
			103.30	0.20		MADE GROUND: Soft brown slightly sandy slightly gravell	v CLAY Sand is		-	
				_		fine to coarse. Gravel is subrounded fine to coarse.	, 02 111 04114 15		-	
			103.10	0.40		MADE GROUND: Greyish brown very sandy very clayey su			0.5 —	
				-		to coarse GRAVEL with low cobble content and fragments wires, red brick, rope, plastic, ceramics and timber. Sand			-	
				-		Cobbles are subangular.			-	
				- -					-	
				-					1.0	
				- -					-	
				-					_	
				- -					-	
			102.00	1.50					1.5 —	
			102.00	-		End of trial pit at 1.50m			_	
				-					-	
				-					-	
				_					2.0	
				-					-	
				-					-	
				-						
				[2.5 —	
									-	
				-					-	
				-						
				- -					3.0	
				[-	
				_						
				-					_	
									3.5 —	
				- -					7	
				-]	
				Ė					-	
				<u>_</u>					4.0	
				-					_	
				-					-	
				<u> </u>					4.5 —	
				-]	
									-	
				-					-	
147-4	Striker		Pan	narks:						
Struck at (m)	Strikes Remarks	Depth: 1.50	Con	crete enco		at western edge of pit at 0.50mbgl.				
(,		Width: 0.60		groundwat						
		Length: 2.10								
		Stability:		nination R			Last Up			
	Stable			ninated at so	cheduled o	lepth.	20/02/	2024		

length (m)

Project No.: 24-0213

Site: Clloaghknock Glebe Soakaway Testing

Test Location: SA01

Test Date: 19 February 2024



test pit top dimensions 0.60 2.10 test pit base dimensions 0.60 1.50

width (m)

test pit depth (m) 1.50 depth to groundwater before adding water (m) = Dry

	Depth to	Head of water
Time	water surface	in pit
(mins)	(m)	(m)
0	0.72	0.78
1	0.76	0.74
2	0.80	0.70
3	0.86	0.64
4	0.89	0.61
5	0.92	0.58
6	0.93	0.57
8	0.97	0.53
10	1.01	0.49
15	1.09	0.41
20	1.15	0.35
25	1.19	0.31
30	1.30	0.20
45	1.50	0.00

RESULTS (FROM GRAPH BELOW)

Test start

75% head of water at 0.59 m depth to water surface (target) 0.92 m time to reach target depth 5.0 mins

Test end

25% head of water at 0.20 m depth to water surface (target) 1.31 m time to reach target depth 30.0 mins

test infiltration rate (q) = 0.36 m/h

	depth to water	head of water	time	volume of	Area of walls and		
time	surface	in pit	elapsed	water lost	base at 50% drop	q	q
(mins)	(m)	(m)	(mins)	(m^3)	(m^2)	(m/min)	(m/h)
5	0.92	0.59	25	0.39	2.61	5.9E-03	0.356
30	1.31	0.20	25	0.39	2.01	3.9E-03	0.550

			Proi	ect No.	Project	t Name:		Trial	Pit ID
201				-0213	1 -	hknock Glebe Soakaway Testing		mai	11(10
	CAUS	EWAY SEOTECH		dinates	Client:			SA	\02
		EOTECH			NDFA				
Method:				40.23 E	Client's	s Representative:		Sheet	: 1 of 1
Soakaway Testi	ng		/129	59.27 N	Malone O'Regan Consulting Engineers				e: 1:25
Plant:				vation	Date:	Logger		EIN	۱AL
3t Tracked Exca				7 mOD	19/02/	2024 RW			VAL.
Depth (m)	Sample / Tests	Field Records	Level (mOD)	Depth (m)	Legend	Description	Water	8	
				-		TOPSOIL			
			101.77	0.20		MADE GROUND: Brownish grey sandy silty subangular fine to co	narse		_
				-		GRAVEL with low cobble content and fragments of brick, ceram			-
				-		timber. Sand is fine to coarse. Cobbles are subangular.			0.5 —
			101.37	0.60		MADE GROUND: Reddish brown sandy very silty subrounded fir			-
			101.27	0.70		coarse GRAVEL with fragments of red brick. Sand is fine to coars	e.		_
				-	× × ×	Reddish brown sandy very silty subrounded fine to coarse GRAV is fine to coarse.	EL. Sand		_
			100.97	1.00	× × ×				1.0 -
			200.57	-	(× × × × ×	Soft reddish brown slightly gravelly sandy SILT. Sand is fine to co Gravel is rounded fine to coarse.	arse.		_
				_	× × × ×	1 q			_
				-	(× × ×)				-
			100.47	1.50	× × × ×	5-1-6-1-6-1-6-1-6-1-6-1-6-1-6-1-6-1-6-1-			1.5 —
				-		End of trial pit at 1.50m			_
				-					_
				-					2.0
				-					-
				-					_
				-					2.5 —
				-					_
				-					-
									3.0 —
				-					_
				-					_
									3.5 —
				-					_
				-					=
				<u>-</u>					4.0
				-					_
				-					_
				-					4.5 —
				-					_
				-					-
	Caulte -		Pon	narks:					
Water Struck at (m)	Strikes Remarks	Depth: 1.50	1	narks: groundwat	er encou	ntered.			
		Width: 0.60							
		Length: 2.00							
		Stability:		nination R			Last Upda		
		Stable	Tern	ninated at so	cheduled o	depth.	20/02/20	24	141147

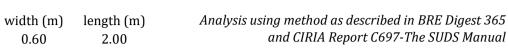
Project No.: 24-0213

Site: Coolaghknock Glebe Soakaway Testing

Test Location: SA02

Test Date: 19 February 2024

test pit top dimensions



test pit base dimensions 0.60 1.80

test pit depth (m) 1.50 depth to groundwater before adding water (m) = Dry

	Danth to	Hood of water
	Depth to	Head of water
Time	water surface	in pit
(mins)	(m)	(m)
0	0.68	0.82
1	0.69	0.81
2	0.69	0.81
3	0.70	0.80
4	0.71	0.79
5	0.72	0.78
6	0.73	0.78
8	0.75	0.75
10	0.77	0.73
15	0.79	0.71
20	0.81	0.69
30	0.87	0.63
60	1.00	0.50
90	1.10	0.40
120	1.20	0.30
150	1.25	0.25
180	1.25	0.25

RESULTS (FROM GRAPH BELOW)

Test start

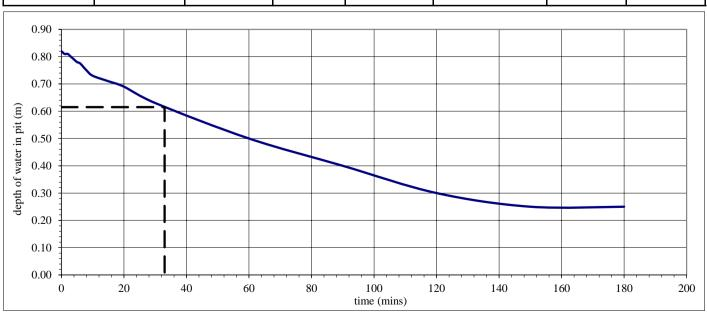
75% head of water at 0.62 m depth to water surface (target) 0.89 m time to reach target depth 33.0 mins

Test end

25% head of water at 0.21 m depth to water surface (target) 1.30 m time to reach target depth not reached

infiltration rate (q) is very low

	depth to water	head of water	time	volume of	Area of walls and		
time	surface	in pit	elapsed	water lost	base at 50% drop	q	q
(mins)	(m)	(m)	(mins)	(m^3)	(m^2)	(m/min)	(m/h)
33	0.89	0.62	N/A				
			IN/A				



			Proi	ect No.	Project	Name:		rial Pit ID	
- 201				0213	1	hknock Glebe Soakaway Testing	'	IIai FILID	
	CAUS	EWAY EOTECH			Client:		SA03		
	——G	EOTECH	Coor	dinates	NDFA			3,703	
Method:			674156.24 E		Client's	CI	heet 1 of 1		
Soakaway Testi	ng		7128	82.92 N		e O'Regan Consulting Engineers		Scale: 1:25	
Plant:			Elev	vation	Date:	Logger:		Caic. 1.25	
3t Tracked Exca	avator		101.95		19/02/			FINAL	
Depth	Sample /	Field Records	Level	Depth	Legend	Description	Water		
(m)	Tests		(mOD)	(m)	XXXXX	TOPSOIL	3		
			101.85	0.10		MADE GROUND: Brown very gravelly very clayey fine to coarse S	AND.	_	
						Gravel is subrounded fine to coarse.			
				-				_	
				- -				0.5 —	
				-				-	
			101.05	- 0.90			1.6	4	
				-		Greyish brown very gravelly fine to coarse SAND. Gravel is round to coarse.	еа ппе	1.0	
								-	
				-					
			100.45	1.50		End of trial pit at 1.50m		1.5 —	
				-				-	
				-				-	
				-				2.0	
								-	
				-					
				-				2.5 —	
								-	
				-					
				-				3.0	
								-	
				-					
				-				3.5 —	
				-				-	
				-					
				-				4.0	
				-				-	
				-					
				-				4.5	
				-				-	
				-]	
				-					
Water	Strikes	Depth: 1.50		arks:	•				
Struck at (m)	Remarks	Width: 0.60	Nog	groundwat	er encou	ntered.			
		Length: 2.10							
		Stability:	Tern	nination R	eason	I	Last Update	d	
		Moderately Stable		inated at so		lepth.	20/02/2024		
	1	1	1			•	, ,	1 = 1 + [0]	

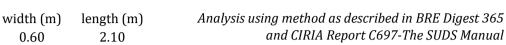
Project No.: 24-0213

Site: Coolaghknock Glebe Soakway Testing

Test Location: SA03

Test Date: 19 February 2024

test pit top dimensions



test pit base dimensions 0.60 1.90

test pit depth (m) 1.50 depth to groundwater before adding water (m) = Dry

	Depth to	Head of water
Time	water surface	in pit
(mins)	(m)	(m)
0	0.69	0.81
1	0.70	0.80
2	0.72	0.78
3	0.74	0.76
4	0.76	0.74
5	0.78	0.72
6	0.80	0.70
8	0.82	0.68
10	0.84	0.66
15	0.88	0.62
20	0.92	0.58
30	1.00	0.50
60	1.30	0.20
90	1.46	0.04

RESULTS (FROM GRAPH BELOW)

Test start

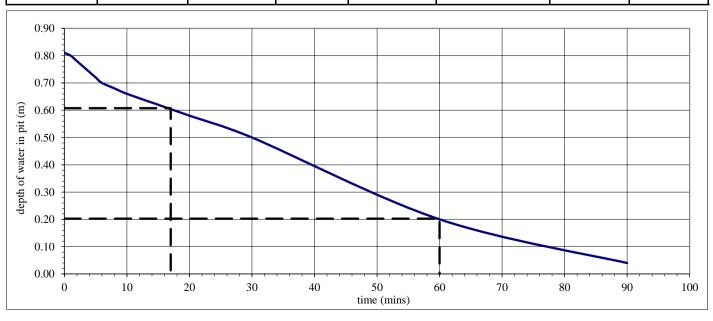
75% head of water at 0.61 m depth to water surface (target) 0.89 m time to reach target depth 17.0 mins

Test end

25% head of water at 0.20 m depth to water surface (target) 1.30 m time to reach target depth 60.0 mins

test infiltration rate (q) = 0.21 m/h

	depth to water	head of water	time	volume of	Area of walls and		
time	surface	in pit	elapsed	water lost	base at 50% drop	q	q
(mins)	(m)	(m)	(mins)	(m^3)	(m ²)	(m/min)	(m/h)
17	0.89	0.61	43	0.47	3.19	3.5E-03	0.208
60	1.30	0.20	43	0.47	3.17	3.31-03	0.208



			Proi	ect No.	Droject	t Name:		Trial Pit ID
201				-0213		hknock Glebe Soakaway Testing		iliai i i i i
	CAUS	EWAY EOTECH		dinates	Client:			SA04
		EOLECH			NDFA			
Method:				52.24 E	Client's	s Representative:		Sheet 1 of 1
Soakaway Testi	ng		/12/	70.34 N	Malone	e O'Regan Consulting Engineers		Scale: 1:25
Plant:				vation	Date:	Logger:		FINAL
3t Tracked Exca				3 mOD	20/02/	2024 RW		
Depth (m)	Sample / Tests	Field Records	Level (mOD)	Depth (m)	Legend	Description	Water	
				-		TOPSOIL		_
			97.23	0.20		MADE GROUND: Soft brown slightly sandy gravelly CLAY with lov	v cobble	_
				-		and boulder content and fragments of concrete, red brick and cl	oth.	-
			96.93	0.50		Sand is fine to coarse. Gravel is subangular fine to coarse. Cobbli subangular. Boulders are subangular up to 1200mm.		0.5
			30.33	0.30		Brown sandy very clayey subrounded fine to coarse GRAVEL. Sar to coarse.	nd is fine	-
								_
				-				-
			96.53	0.90	× × × ×	Soft brown slightly gravelly sandy SILT. Sand is fine to coarse. Grasbrounded fine to medium.	avel is	1.0
				-	× × × × ×	subrounded fine to mediam.		_
				_	× × × ×			_
				-	× × × ×			_
			95.93	1.50	× × × ×			1.5
				-		End of trial pit at 1.50m		-
				-				-
				- -				2.0
				-				-
				-				
				-				2.5 —
				-				
				-				-
				-				3.0
				-				
				-				-
				-				-
				-				3.5 —
								-
				-				
				[4.0 —
				-				-
				-				
				[]
				<u> </u>				4.5
				-				
				-]
				-				-
			<u> </u>					
	Strikes	Depth: 1.50	1	narks: groundwat	ter encou	ntered.		
Struck at (m)	Remarks	Width: 0.60	""	,	2cou			
		Length: 2.10						
		Stability:	Terr	nination R	Reason		Last Updat	ted
		Unstable	Term	ninated at so	cheduled o	depth.	20/02/202	4 AGS

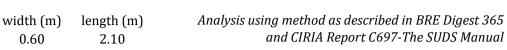
Project No.: 23-0213

Site: Coolaghknock Glebe Soakaway Testing

Test Location: SA04

Test Date: 20 February 2024

test pit top dimensions



test pit base dimensions 0.60 1.90

test pit depth (m) 1.50 depth to groundwater before adding water (m) = Dry

	Depth to	Head of water
Time	water surface	in pit
(mins)	(m)	(m)
0	0.66	0.84
1	0.69	0.81
2	0.70	0.80
3	0.72	0.78
4	0.73	0.77
5	0.74	0.76
6	0.76	0.74
8	0.78	0.72
10	0.80	0.70
15	0.85	0.65
20	0.89	0.61
25	0.93	0.57
45	1.05	0.45
60	1.10	0.40
90	1.21	0.29
120	1.40	0.10
150	1.45	0.05
_	_	_

RESULTS (FROM GRAPH BELOW)

Test start

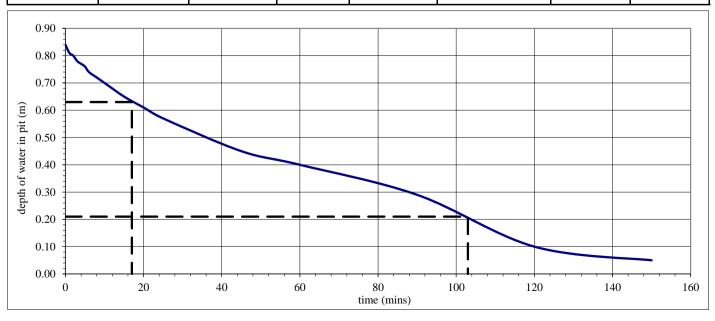
75% head of water at 0.63 m depth to water surface (target) 0.87 m time to reach target depth 17.0 mins

Test end

25% head of water at 0.21 m depth to water surface (target) 1.29 m time to reach target depth 103.0 mins

test infiltration rate (q) = 0.11 m/h

	depth to water	head of water	time	volume of	Area of walls and		
time	surface	in pit	elapsed	water lost	base at 50% drop	q	q
(mins)	(m)	(m)	(mins)	(m^3)	(m^2)	(m/min)	(m/h)
17	0.87	0.63	86	0.49	3.27	1.8E-03	0.105
103	1.29	0.21	80	0.49	3.27	1.01-03	0.103





APPENDIX C PIT PHOTOGRAPHS





SA01





SA01





SA01





SA01








SA01





SA01





SA01





SA02





SA02





SA02





SA02





SA02







SA02







SA02





SA03





SA03





SA03





SA03





SA03





SA03





SA03





SA04







SA04





SA04





SA04





SA04





SA04





SA04







SA04

